## PROPOSED: 2D POTOMAC RIVER SPILL MODEL

Cherie Schultz, Ph.D. Director, CO-OP Operations Interstate Commission on the Potomac River Basin

# POTOMAC BASIN SPILL RESPONSE

ICPRB staff receive notification (24/7!)

Spill model generates travel times & peak concentrations

Downstream utilities are notified

When reporting a spill to ICPRB, please provide the following:

- 1. Name and telephone number;
- 2. Location of spill, including
  - a) name of affected stream and
  - b) street address and/or latitude and longitude;
- 3. Identity of spill material; and
- 4. Estimated quantity of material spilled
  - (total mass or volume or discharge rate).

# CURRENT SPILL MODEL(S)

### Simulate longitudinal transport of dissolved contaminants (1D)

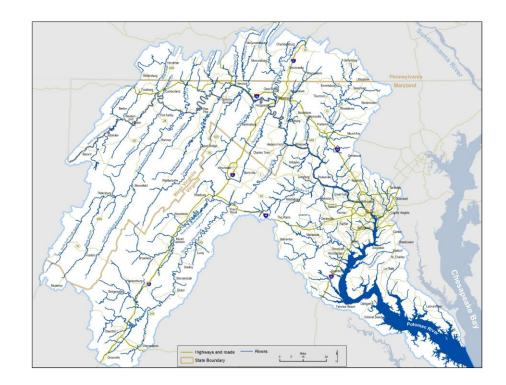
- ICPRB's spill model
- RiverSpill
- IC Water

### Strengths

- Few data needs
- Quick results

### Limitations

- Do not simulate floating contaminants
- No info provided on transverse migration



# PROPOSED: POTOMAC RIVER 2D SPILL MODEL

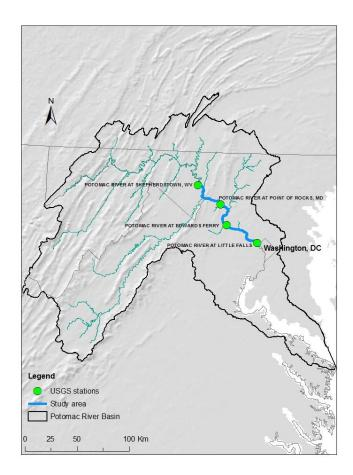
<u>Objective</u>: Predict longitudinal and transverse transport of floating contaminants in Potomac mainstem

#### Phase 1

- Collect LIDAR bathymetric data for the Potomac mainstem
- Construct steady flow GNOME\* model

### Phase 2

 Construct unsteady flow model and couple to to GNOME



# GNOME

### From NOAA's Office of Response and Restoration

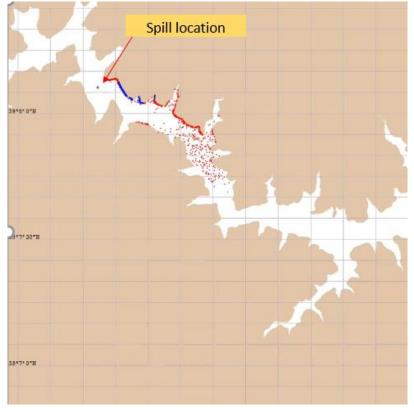
Predicts fate and transport of oil on water bodies

- Movement due to currents & wind
- Chemical and physical "weathering"

### Requires bathymetric data

# GNOME steady flow models (ICPRB)

- WSSC's Rocky Gorge Reservoir
- Fairfax Water's Occoquan Reservoir



GNOME simulation of distribution of oil in Rocky Gorge

# PROJECT STATUS — EXPLORATORY PHASE

ICPRB & USGS are discussing potential Potomac mainstem LIDAR bathymetry project

- Additional science applications?
- Possibility of broader partnerships?
- Funding sources?

