
SOURCE WATER PROTECTION IN THE POTOMAC RIVER BASIN — A STORY MAP

May 1, 2019 Kathleen McAllister, Horsley Witten Group



SOURCE WATER PROTECTION IN THE POTOMAC RIVER BASIN

- Background
- 2. A public-facing resource
- 3. Content development
- 4. Why a Story Map
- Demonstration



1. BACKGROUND


2002 DC SWA


Expanding utilization of WaterSuite

- Online monitoring
- Identification of potential contamination sources/inventories

Ongoing source water protection efforts across the basin

Where can we contribute?





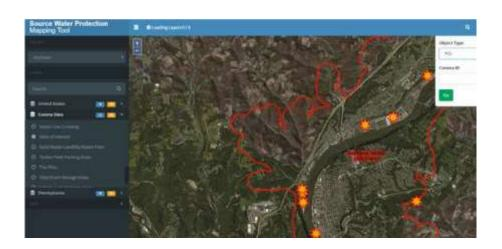
2. A PUBLIC-FACING RESOURCE

WaterSuite helps utilities with technical source water assessment activities

Highlights the ongoing SWP efforts in the Potomac Basin

Provides users with an easily streamlined interface to see information and access data

Tells a story...





3. CONTENT DEVELOPMENT

Conducted interviews – Water utilities, ICPRB, MWCOG, EPA Chesapeake Bay Program, EPA R3, VA DEQ, WaterSuite/Corona

Reviewed relevant reports, literature, & collected and analyzed data

Developed content first, then moved it into ArcGIS Story Map format

4. WHY ARC GIS STORY MAP?

Benefits

Built on EPA's ArcGIS Online account (HW guest user access)

Easy review for EPA

Easy for HW to make edits, update

Ability to reach more stakeholders online

Drawbacks

Templates are limited

Some people still like paper copies

QUESTIONS?

Cathy Magliocchetti
Source Water Protection Team
EPA Region III

magliocchetti.catherine@epa.gov
215.814.2174

Kathleen McAllister
Senior Environmental Planner
Horsley Witten Group
kmcallister@horsleywitten.com
774-413-2999, ext. 204